

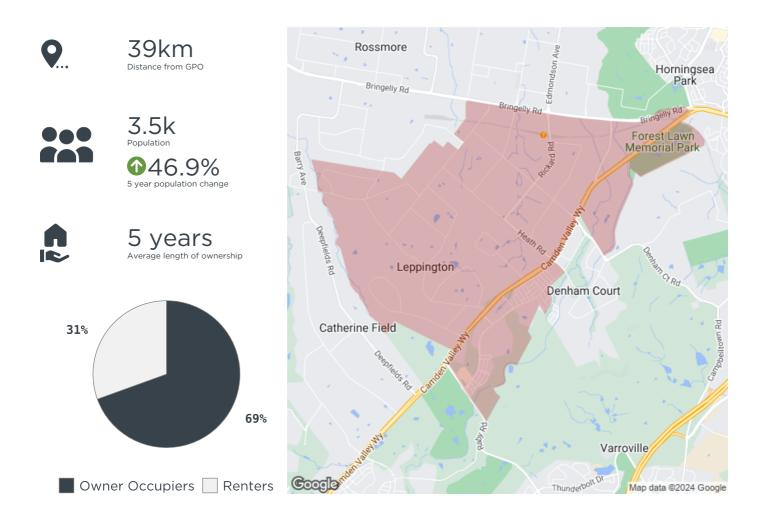
# Leppington NSW 2179

Stuart Zullo 0418 663105 / Sam Loschiavo 0475 739071



Phone: 02 9731 6204





The size of Leppington is approximately 21.2 square kilometres. It has 5 parks covering nearly 3.4% of total area. The population of Leppington in 2011 was 2,383 people. By 2016 the population was 3,501 showing a population growth of 46.9% in the area during that time. The predominant age group in Leppington is 30-39 years. Households in Leppington are primarily couples with children and are likely to be repaying \$2400 - \$2999 per month on mortgage repayments. In general, people in Leppington work in a managers occupation. In 2011, 68.4% of the homes in Leppington were owner-occupied compared with 66.5% in 2016. Currently the median sales price of houses in the area is \$1,143,000.

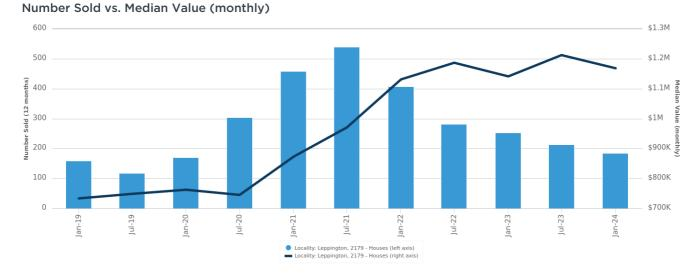
Total dwellings	Total new listings*	Median Value	Total number currently listed
3,794	219	\$1,178,192	49
93	2	\$673,176	2

\*Total number of unique properties listed for sale over the past 12 months.

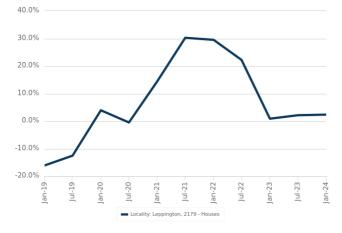
### 06 May 2024



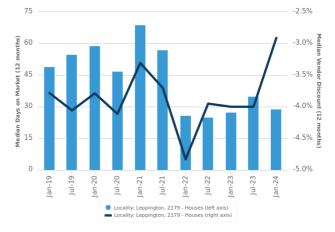
Houses: For Sale

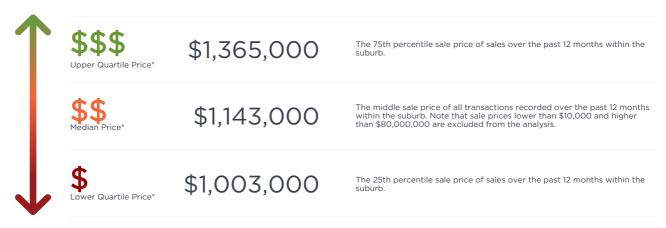


Change in Median Value



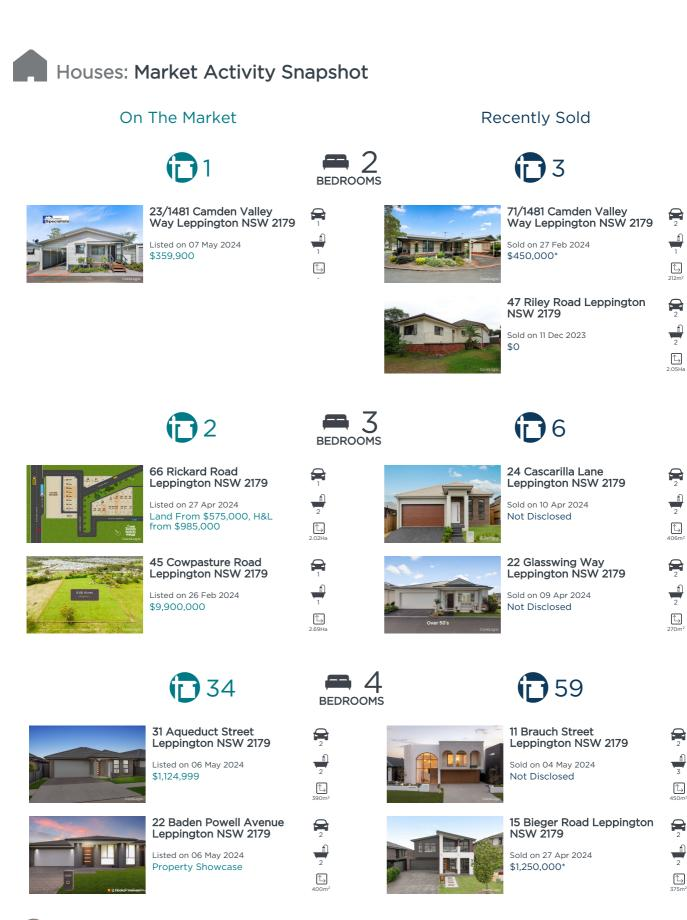
Median Days on Market vs. Median Vendor Discount





\*Statistics are calculated over a rolling 12 month period

06 May 2024



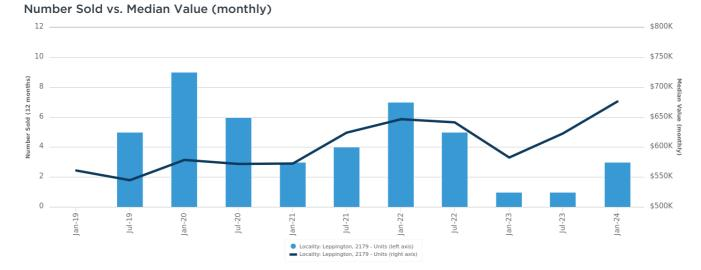
= number of houses currently On the Market or Sold within the last 6 months

\*Agent advised

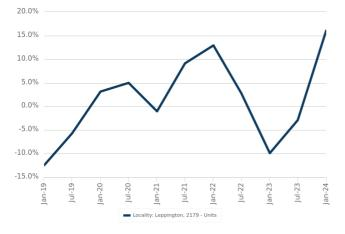
### 06 May 2024



Units: For Sale



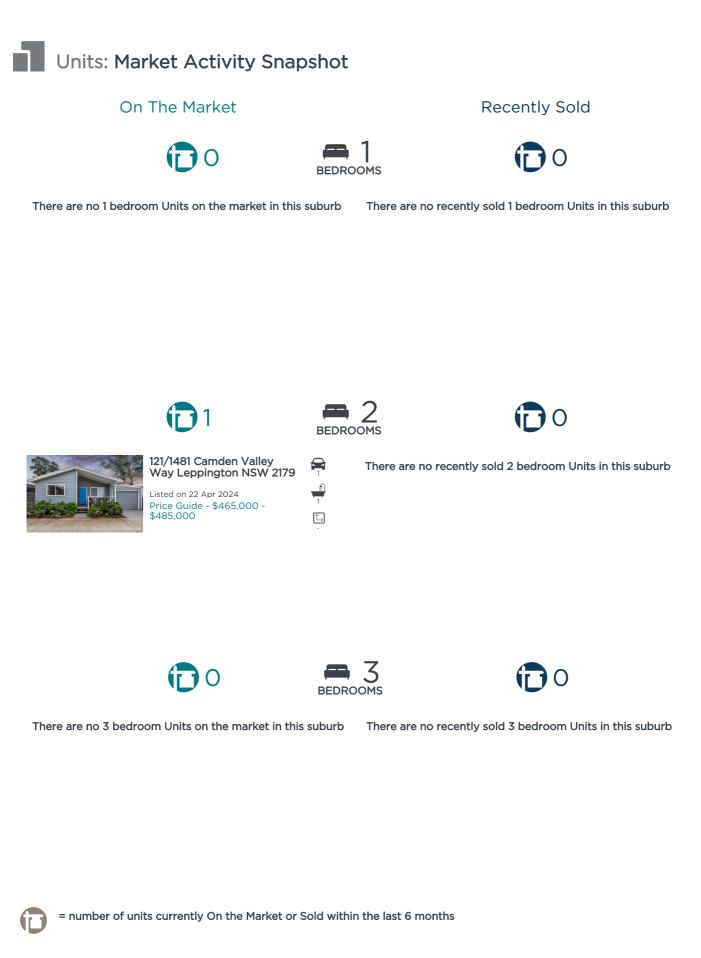
Change in Median Value



1	<b>\$\$\$</b> Upper Quartile Price*	\$638,250	The 75th percentile sale price of sales over the past 12 months within the suburb.
	Median Price*	\$608,000	The middle sale price of all transactions recorded over the past 12 months within the suburb. Note that sale prices lower than \$10,000 and higher than \$80,000,000 are excluded from the analysis.
$\downarrow$	S Lower Quartile Price*	\$345,000	The 25th percentile sale price of sales over the past 12 months within the suburb.

\*Statistics are calculated over a rolling 12 month period

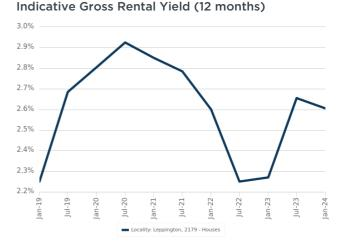
06 May 2024





Houses: For Rent





# Houses: Rental Activity Snapshot

	For Re	nt BEDROOMS	
<b>9a Bresman Street</b> Leppington NSW 2179 Listed on 29 Apr 2024 \$525/W	T ASOm <sup>2</sup>		
<b>148 Alma Road Leppington</b> <b>NSW 2179</b> Listed on 06 May 2024 \$700/W	7 6 1 2.07Ha	BEDROOMS	<b>51 Pluto Avenue</b> <b>Leppington NSW 2179</b> Listed on 06 May 2024 \$680/W
<b>71 Byron Road Leppington</b> <b>NSW 2179</b> Listed on 06 May 2024 \$770/W	13 13 1 1 1 1 1 1 1 1 13	BEDROOMS	<b>21 Crystal Palace Way</b> <b>Leppington NSW 2179</b> Listed on 06 May 2024 \$780/W



= number of houses observed as On the Market for Rent within the last month

06 May 2024

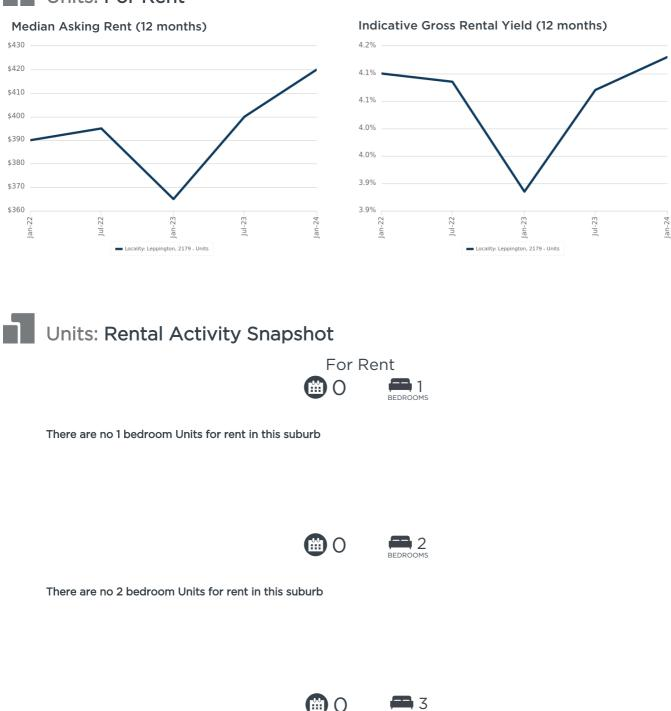
 $\widehat{\square}$ 

 $\searrow$ 



7

# Units: For Rent



There are no 3 bedroom Units for rent in this suburb

= number of units observed as On the Market for Rent within the last month

06 May 2024

FDROC



## DISCLAIMER

#### Copyright

This publication reproduces materials and content owned or licenced by CoreLogic and may include data, statistics, estimates, indices, photographs, maps, tools, calculators (including their outputs), commentary, reports and other information (CoreLogic Data).

### CoreLogic Standard Disclaimer

The CoreLogic Data provided in this publication is of a general nature and should not be construed as specific advice or relied upon in lieu of appropriate professional advice.

While CoreLogic uses commercially reasonable efforts to ensure the CoreLogic Data is current, CoreLogic does not warrant the accuracy, currency or completeness of the CoreLogic Data and to the full extent permitted by law excludes liability for any loss or damage howsoever arising (including through negligence) in connection with the CoreLogic Data.

This publication contains data and statistics provided by the Australian Bureau of Statistics, available at http://www.abs.gov.au/ and reproduced under Creative Commons Attribution 2.5 http://creativecommons.org/licenses/by/2.5/au/legalcode.

#### Mapping Data

A map showing an area or boundaries of a property is indicative only and may not be complete or accurate.

### State and Territory Data

Contains property sales information provided under licence from the Land and Property Information ("LPI"). RP Data Pty Ltd trading as CoreLogic is authorised as a Property Sales Information provider by the LPI.

If you have any questions or concerns about the information in this report, please contact our customer care team.

Within Australia: 1300 734 318 Outside Australia: (+61) 7 3114 9999 Email us:customercare@corelogic.com.au